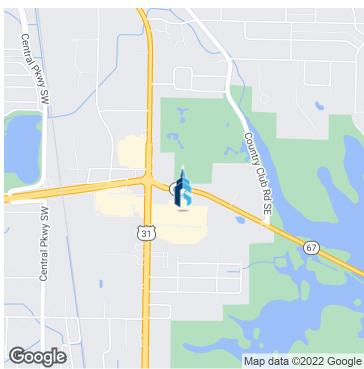


Decatur, AL 35601



Decatur, AL 35601



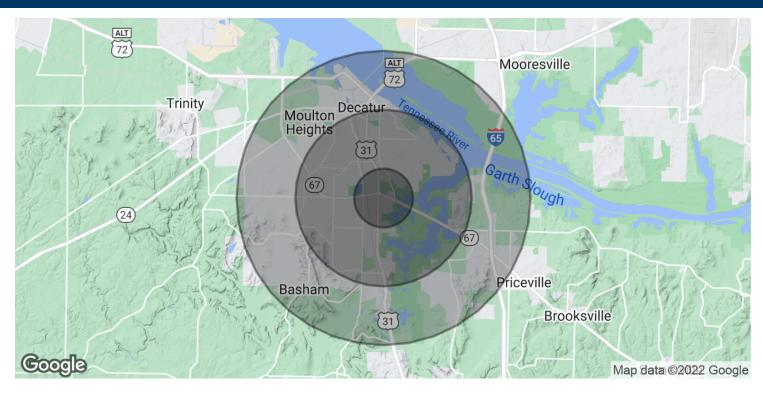


OFFERING SUMMARY			
\$200,000			
5.3 Acres			
M-1			

PROPERTY OVERVIEW

Land available in the Decatur city limits with access to State Highways 67 and 24 and US Highway 72. Consists of 2 parcels divided by Nelms Road with 354.45 feet of frontage on West Moulton Street.

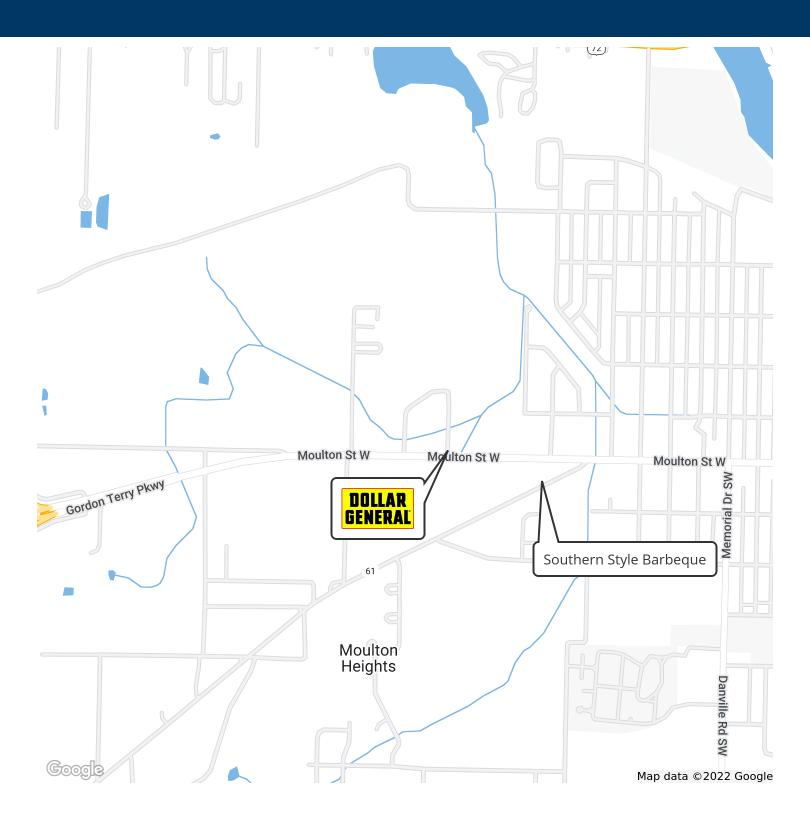
Decatur, AL 35601



POPULATION	1 MILE	3 MILES	5 MILES
Total Population	4,196	31,090	59,805
Average Age	32.6	35.8	36.3
Average Age (Male)	27.2	32.7	33.6
Average Age (Female)	34.1	37.9	38.2

HOUSEHOLDS & INCOME	1 MILE	3 MILES	5 MILES
Total Households	1,565	12,560	24,185
# of Persons per HH	2.7	2.5	2.5
Average HH Income	\$34,767	\$47,913	\$51,988
Average House Value	\$46,922	\$112,212	\$131,282
* Demographic data derived from 2020 ACS - US Census			

Decatur, AL 35601



Decatur, AL 35601



EMMETTE BARRAN, CCIM

Qualifying Broker

ebarran@gatewaycommercial.net **Direct:** 256.355.0721 | **Cell:** 256.303.1703

AL #00005740-0

EDUCATION

Auburn University (BS, Finance)

MEMBERSHIPS

State of Alabama Real Estate Commissioner - CCIM (Certified Commercial Investment Member); International Council of Shopping Centers (ICSC) Member

Gateway Commercial Brokerage, Inc.

300 Market St, NE Suite 3 Decatur, AL 35601 256.355.0721